

REFINED MARKER TECHNOLOGY FOR

UNDERGROUND UTILITIES

DIG SAFE. DIG RIGHT. SAVE TIME.

Mark and Locate ALL Buried Services:

Water / Gas / Comms / Electric & Others.





FAST. ACCURATE. RELIABLE.

GetOmniMarker.com



MARKING, DETECTING & MAPPING YOUR NETWORKS



A marker for your site's essential needs

The need to increase safety during works and preserve buried assets.

Unclear cartography, old uncharted connections, etc. and lack of knowledge of the location of underground networks can lead to considerable damage every year: pollution of the environment, health risks for workers, disruption to residents, floods, electrocution, etc.

Plastic pipes and other non-conductive services are especially difficult to locate normally, but with markers you can quickly and easily resolve all these issues.

Legislation around the world is getting tighter regarding street-works.



France

Building without destroying is the objective of the NF S70-003 Standard. In force in France since July 2012, it oversees the preparation and execution of works carried out near underground and overhead networks.



UK

In the UK there are similar recommendations but not yet legislation. But those digging must always beware and check with other utilities and survey the best they can.



North America & Australia

Similarly, in North America and Australia, there are various "dial before you dig" and "job-ticketing" schemes operated nationally, by states and cities. All aiming to reduce disruption end ensure that the best possible practices are followed.



Main challenge for network operators facing these new standards:

- **⊘** Increase safety during works
- Preserve buried assets
- **⊘** Resident impact

- **⊘** Project site delays
- **⊘** Costs management

A marker for each type of network

Drinking water, gas, telecommunications, sanitation, electricity, lighting, etc.

Passive markers are an essential tool for network asset management. They are buried alongside new networks as they are deployed or during maintenance work.

Used for marking the network and its key points (connections, elbow, depth or direction change), they have demonstrated their unique ability to precisely locate and identify the network location regardless of the type of the soil in which they are buried (earth, sand, concrete, etc.).

Passive markers can be identified in the presence of power supply networks, metal pipes, grids and other passive markers, provided that the installation conditions are met.

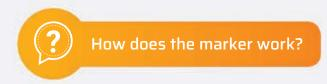
Red for electricity, blue for water, etc. these markers with several different colors and frequencies save time, optimize human and material resources and help avoid costly maintenance errors.



REFINED MARKER TECHNOLOGY

FOR EVERY APPLICATION

Passive markers: Precision localization, over 1.50 m deep.



The passive marker uses a magnetic antenna. It consists of an inductive coil acting as an antenna and capacitance allowing the LC circuit to resonate at the precise working frequency. Tempo Communications markers are passive antennas with no power or active components. The marker derives its energy from the magnetic field of the detector.

Their housing is made of the same high-density polyethylene as the majority of buried plant, very robust, waterproof, and resistant to the action of chemicals and temperature hazards. The markers are interoperable since they operate on well-defined frequencies according to industry standards: 145.7 kHz for drinking water, 101.4 kHz for telecommunications, 83 kHz for gas, etc.

The markers are detected by induction (without

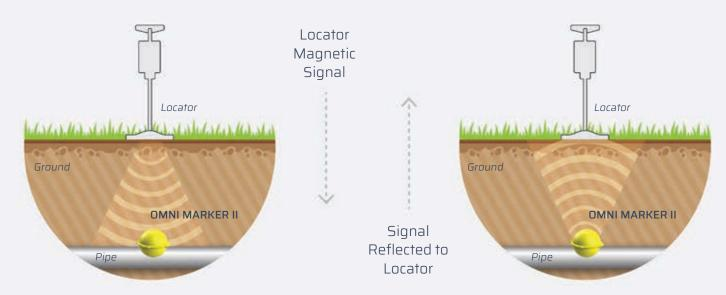
contact, from above the surface). This non-intrusive technique makes it possible to locate all pipelines, regardless of their nature. This enhances the quality of any survey carried out before work; helping to reduce confusion and enhance safety.

Marking your networks: <1%* of the overall cost of a project. Less than the cost of pulling out a pipeline!

By positioning them throughout the network and using complementary solutions (marker detector and GPS plus GIS database), they can be mapped, point by point, with GPS coordinates (X,Y) and the depth of the network (Z).

*According to studies conducted by Tempo Communications.

May be changed without notice



Omni Marker II's Self-Leveling Large Diameter Coil Structure Ensures Precise Location.



Easily Located Up To 5 ft. Away

The Omni Marker II provides a strong field that is easy to detect months or years later, with a signal peak directly above the marker for precise location within inches.

No need to stay level when buried.

The Omni Marker II's self-leveling coil assembly means you can "fit and forget". Attach the marker to the service and backfill. The coil will settle to give a precision location directly above.



Passive, High Reliability Design Assures

The Omni Marker II contains no batteries or active components, and is built using the same high-reliability, long life materials as its predecessor ensuring that these markers will last as long as your buried plant.



High Reliability Design Assures Lightweight, with No Hazardous Chemicals Many Years of Service The Omei Marker II contains no notentially

The Omni Marker II contains no potentially hazardous chemicals. This eliminates the need for material safety data sheets. Plus, the Omni Marker II's durable, lightweight design keeps your shipping and storage costs low while giving you years of reliable service.

Compatible with All Marker Locators

Because Omni Marker II uses industry standard frequencies, they will work with any electronic marker locating devices. Ask your sales representative about the EML100 Marker-Mate™ locator which can detect them all with it's unique "scan" mode.







Increase the safety of your employees and preserve your assets.

The presence of passive markers also makes it possible to quickly verify the plans communicated to the field teams by the network operators, to precisely position within the network and avoid clashes with other buried utilities

In the event of emergency work, the presence of markers is very useful, aiding the quick and easy search of all networks to avoid, and thus avoiding costly maintenance errors.



Locate notable points on the network

Whether it is gas, electricity, telecommunications, district heating or water, a network usually has some key points, which also represent weaknesses:

- Wastewater connection
- Junction boxes access chambers
- Repair or splice
- Network crossing
- Change of direction and change of level

These notable points are generally difficult if not impossible to spot from the outside by the field teams. The installation of passive markers, allows future workers to identify them quickly by differentiating them from the rest of the network.



Mapping the network at lower cost: closed trench geo-referencing

The geo-referencing of an open trench network requires the regular presence of a competent person and the availability of the appropriate equipment.

This service can be quickly become very expensive.

One solution: closed trench geo-referencing by positioning markers along the network during works.

This then followed, perhaps within a few weeks by a precision survey to complete the regulatory compliance of the installation and logging of the mapping surveys.



REFINED MARKER TECHNOLOGY **EASY INSTALLATIONS**




Installation instructions

Passive markers are placed on top of the object to be marked or on the side, just be consistent, to a maximum depth of 1.5m. They are fixed with one or two cable ties or using special adhesive clips. The marker can be buried in any orientation as their peak sensitivity is always directly above. As to how many should be used: The following practices are the most widespread:

Linear Runs

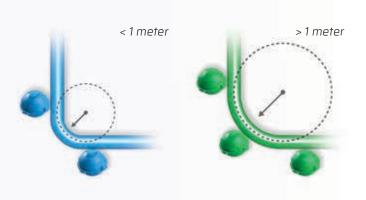
In linear runs, a marker is usually placed every 20 meters.



Radial Runs


for a radius of curvature less than 1 meter, 2 markers will be placed (most frequent cases for a connection)

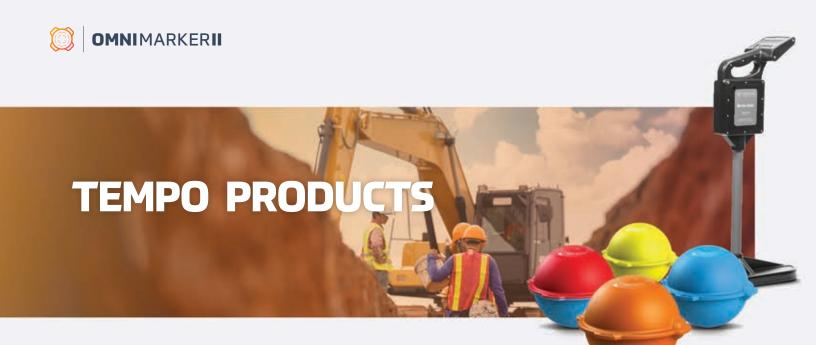
for a radius of curvature greater than 1 meter 3 markers will be placed



Bypass Attachments

If there is an underground bypass attachment, a marker may be placed on the network as close as possible to the bypass attachment. It represents the starting point of the connection to the network.





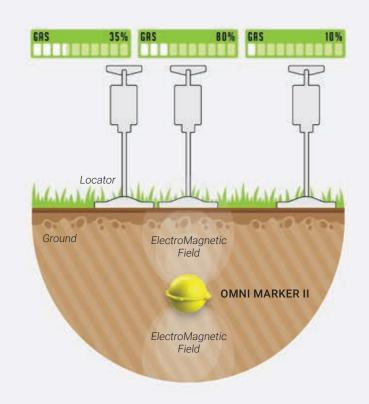
Omni Marker II: The superior "ball"

Designed for use in narrow trenches ranging from 10 cm wide to 1.50 m deep, this passive electronic marker contains a self-leveling coil.

The Omni Marker II contains a large diameter resonant coil structure. When excited by a locator at the standard frequency, these totally passive circuits produce a precise "dipole" magnetic field above and below.

It therefore allows for a precise position, regardless of how it is placed in the ground, optimizing accuracy of location.

Lightweight and posing no risk of pollution, it is totally passive and contains no fluid, and is built with maximum durability in mind. It is designed to last as long as the underground network and can be reused if excavated.



FAST. ACCURATE. RELIABLE.

GetOmniMarker.com

| GENERAL | | | | |
|---------------------|--|--|--|--|
| Case | High density polyethylene | | | |
| Indentification | By color and type of network engraved | | | |
| Range | 1.5 meters deep for all Tempo marker models. | | | |
| Design Service Life | More than 50 years | | | |
| ELECTRIC | | | | |
| Detection Field | Dipole magnetic field | | | |
| Frequency Tolerance | ± 0.35% | | | |
| MECHANICAL | | | | |
| Marker Diameter | 100 mm minimum | | | |
| Weight | 154 grams | | | |
| External Materials | High density polyethylene. Marker is waterproof and resistant to acids, alkalis and solvents. The same material as used for the majority of underground plant and accessories. | | | |

| APPLICATION | COLOR | FREQUENCY | MODEL | PART NUMBER |
|-------------------|----------------|-----------|-------|-------------|
| Non-Potable Water | Purple | 66.4 kHz | OM-01 | 52085010 |
| Cable TV | Orange Black | 77.0 kHz | OM-02 | 52085007 |
| Gas | Yellow | 83.0 kHz | OM-03 | 52085008 |
| Fiber Optic | Yellow Black 🕳 | 92.0 kHz | OM-04 | 52085016 |
| Telephone | Orange | 101.4 kHz | OM-05 | 52085012 |
| Sanitary | Green | 121.6 kHz | OM-06 | 52085009 |
| Europower | Blue Red | 134.0 kHz | OM-07 | 52085015 |
| Water | Blue | 145.7 kHz | OM-08 | 52085013 |
| Power | Red | 169.8 kHz | OM-09 | 52085011 |



Renewed Vision. **Innovation** Forward.

TempoCom.com | tel 800.642.2155